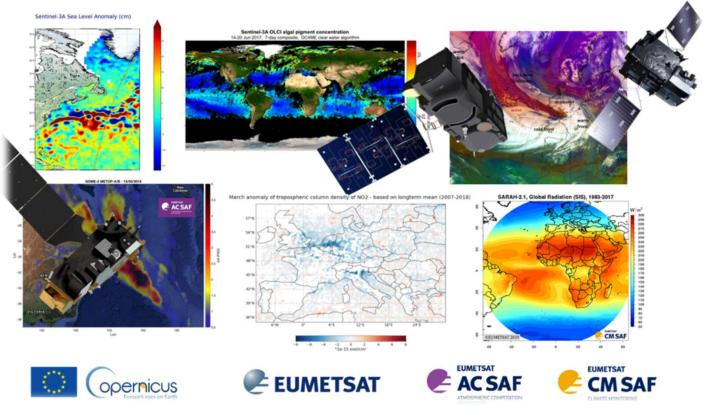
Welcome to the 32th short online course in the series The session will begin at 12 UTC



If you have technical issues, please send a message in the chat box to **Support**. For **Q&A**: go to Slido.com – event code: **#EUMSC32**

Upcoming Short Courses

- 15 June, 12:00 UTC Recent Developments in Altimetry Measurements - Sentinel-6 Michael Freilich, with Ben Loveday, Vinca Rosmorduc, Christine Traeger Chatterjee and Hayley Evers-King
- 30 June, 12:00 UTC Data Access How-to Sessions - New S3 Data (II) Instructors: Ben Loveday, Niklas Jordan Facilitated by: Pablo Benedicto
- 8 September, 12:00 UTC Data Access How-to Sessions - New S3 Data (II) Instructors: Ben Loveday, Niklas Jordan Facilitated by: Pablo Benedicto

<u>https://training.eumetsat.int/</u> →Events → Short Courses

Register at:

https://training.eumetsat.int/course/index.ph p?categoryid=97



EUMETSAT - an intergovernmental Organization

Member States



Tasks

(opernicus

 Develop, maintain, exploit European systems of meteorological satellites, taking into account as far as possible the recommendations of WMO.

 Contribute to operational climate monitoring and the detection of global climatic changes.

Current EUMETSAT Satellites

METOP-B, & -C

LOW EARTH, SUN-SYNCHRONOUS ORBIT

EUMETSAT POLAR SYSTEM (EPS)

SENTINEL-3 A & B

LOW EARTH, SUN-SYNCHRONOUS ORBIT COPERNICUS SENTINEL-3 MARINE MISSION

JASON-2 & -3, Sentinel-6

LOW EARTH, NON-SYNCHRONOUS ORBIT OCEAN SURFACE TOPOGRAPHY MISSION, SHARED WITH CNES/NOAA/EU

> METEOSAT-8 GEOSTATIONARY ORBIT METEOSAT-9 REPLACING METEOSAT-8 FROM 1 JUNE 2022

М	ET	EC	DS	AT	-9,	-10,	-11

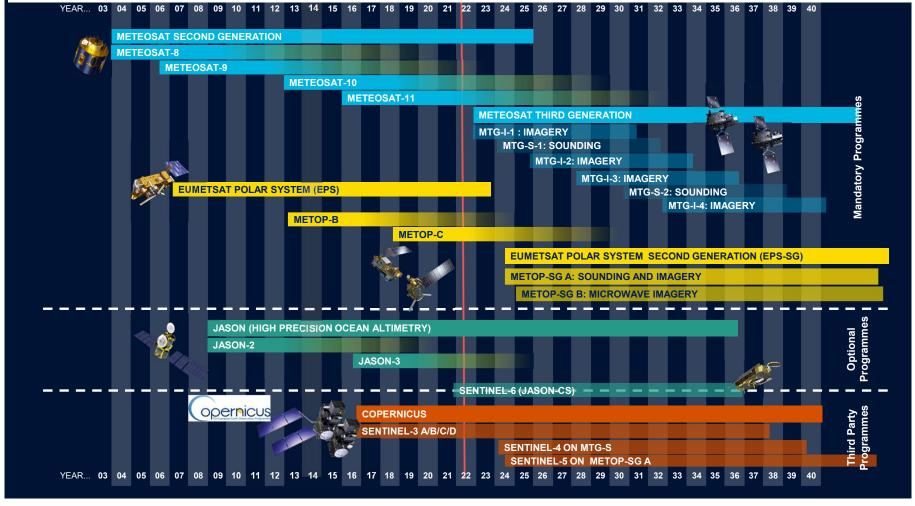
GEOSTATIONARY ORBIT METEOSAT 2ND GENERATION TWO-SATELLITE SYSTEM FULL DISC IMAGERY SERVICE (15 MINS): METEOSAT-11 (0°) RAPID SCAN SERVICE OVER EUROPE (5 MINS): METEOSAT-10 (9.5° E)

METEOSAT Third Generation (MTG), launch 2022

4 EUM/USC/VWG/21/1228490, v1 Draft, 12 May 2021



https://www.eumetsat.int/



EUMETSAT

Discussion Q&A on: slido.com #EUMSC32

Course Material: <u>https://training.eumetsat.int/course/view.php?id=442</u>

If you have technical issues, please send a message in the chat box to **Support**. For **Q&A**: go to Slido.com – event code: **#EUMSC32**

6 EUM/USC/VWG/21/1228490, v1 Draft, 12 May 2021

EUMETSAT




Marine Weather Forecasting

 \bigcirc

Carla Barroso and Ivan Smiljanic EUMETSAT

8 June 2022








How is wind measured from Scatterometers?






By Blue Elf - Own work, CC BY-SA 3.0, https://commons.wikimedia.org/w/index.php?curid=3680068

- ripples or gravity-capillary waves
- wavelength ~ 2 to several centimetres

How do Scatterometers work?

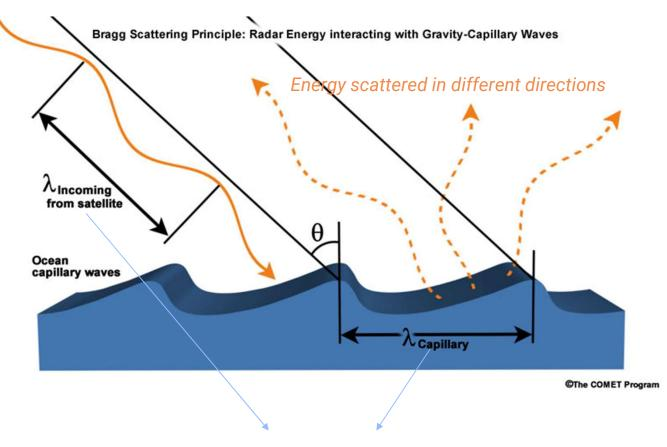
• active remote sensing instruments emitting microwave radiation and detecting its scattering



By Blue Elf - Own work, CC BY-SA 3.0, https://commons.wikimedia.org/w/index.php?curid=3680068

- Scatterometers are not sensitive to large water waves
- Detect the energy returned from the winddriven, centimetre-scale ripples
- The more ripples over a given area and the greater their amplitude, the stronger the scattering effect.

Bragg Principle



- Sensitive to θ
- Scatterometers only see the ocean surface from the side, never directly from above

When the scales of the emitted microwaves and ripples are similar, a resonance occurs between them and radar energy is scattered in different directions

slido



Taking Bragg principle into account what should be the typical wavelengths of microwave radiation used by scatterometers?

(i) Start presenting to display the poll results on this slide.

Scatterometers and Altimeters are Microwave Radars on Polar orbiters

- C-band ~5GHz (~5cm)
- Ku-band ~14GHz (~2cm)
- Measurements are not affected by clouds
- Retrievals are impacted by rain (less in C-band than in Ku-band)

Wind direction – dependence with azimuth angles

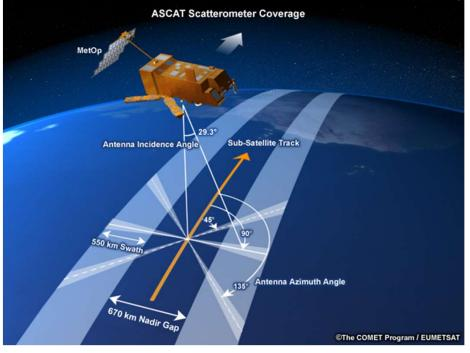
www.eumetsat.int

Scatterometers **can provide wind direction** because they are designed to view a fixed location **from different azimuth angles**.

ASCAT - Advanced Scatterometer (metop) is composed of **two** sets of **three** antennas that cover two distinct areas:

- located to the left (one set)
- to the right (the other set)

of the satellite track - double swath scatterometer



Wind direction – dependence with azimuth angles

www.eumetsat.int


Scatterometers **can provide wind direction** because they are designed to view a fixed location **from different azimuth angles**.

ASCAT - Advanced Scatterometer (metop) is composed of **two** sets of **three** antennas that cover two distinct areas:

- located to the left (one set)
- to the right (the other set)

of the satellite track - double swath scatterometer

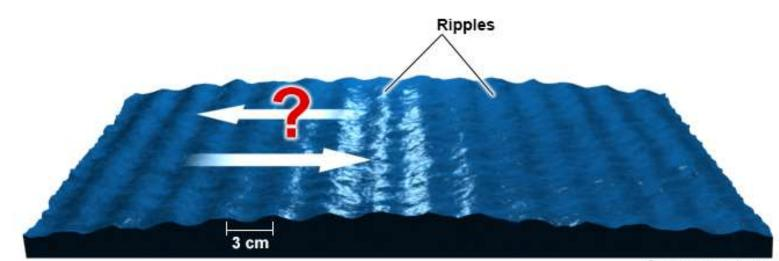
- Every point is scanned at three different azimuth angles (with 45 degrees between them) (i.e., three times) as the satellite moves
 - it's possible to define a most likely solution



www.eumetsat.int

Backscattered Radar Energy From Gravity-Capillary Water Waves





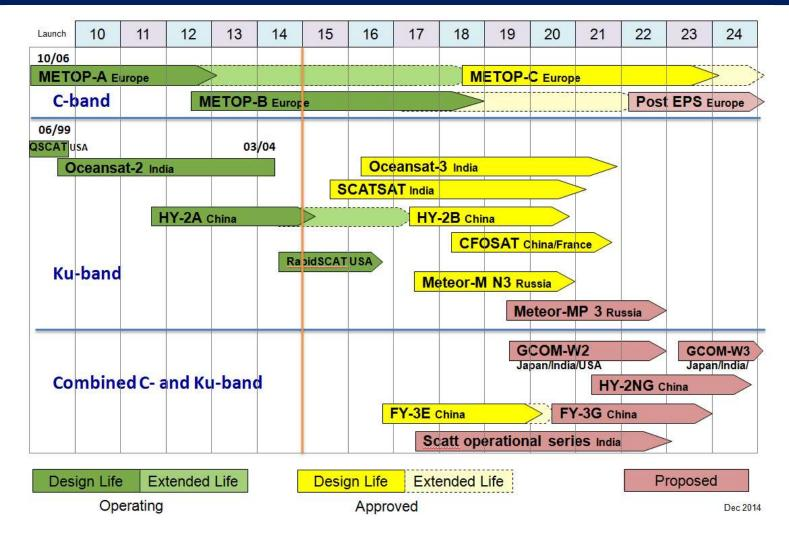
©The COMET Program

slido



(i) Start presenting to display the poll results on this slide.

History of Scatterometers

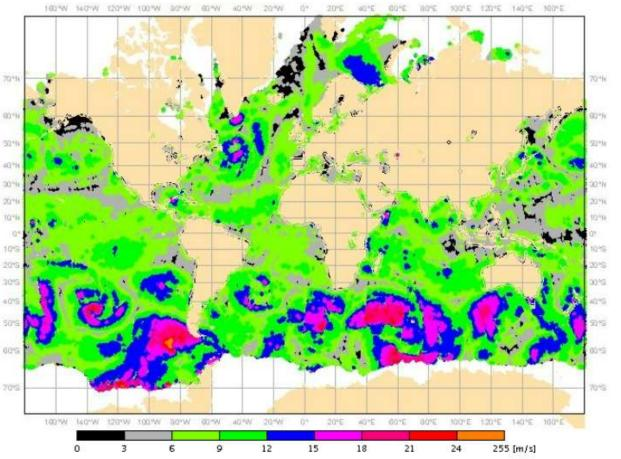


https://ceos.org/ourwork/virtual-constellations/osvw/

Updated @ 2022-06-03 16:28 utc

OSI SAF multi-platform product viewer

Click in the map to zoom in



OSI SAF near real time Wind Products

ASCAT-B 25 km winds
Operational status

EUMETSAT

OSI SAF

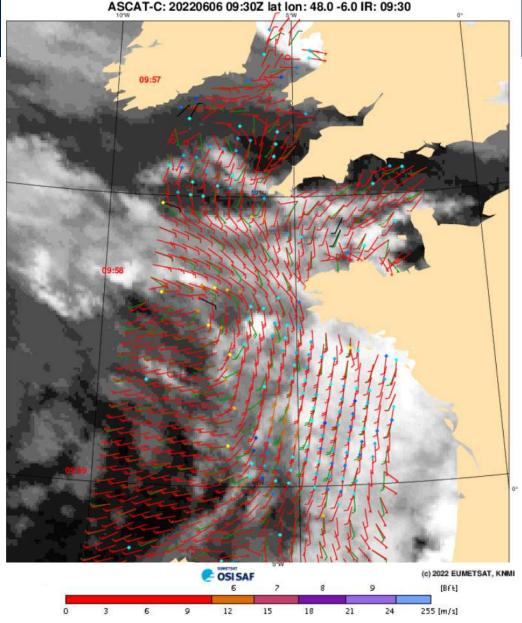
- > ASCAT-B Coastal winds Operational status
- > ASCAT-C 25 km winds Operational status
- > ASCAT-C Coastal winds Operational status
- > HY-2B 25 km winds Operational status
- > HY-2B 50 km winds
- Operational status > HY-2C 25 km winds
- Operational status
- > HY-2C 50 km winds Operational status

- Data corresponds to a 22 h buffer
- Processing software for the wind products developed in the EUMETSAT Numerical Weather Prediction Satellite Application Facility (NWP SAF) and OSI SAF.

https://scatterometer.knmi.nl/tile_prod/

•

- Scatterometer winds (in flags), coloured according to the Beaufort scale + infrared satellite image (from METEOSAT, GOES or Himawari)
- Numerical weather prediction model forecast winds from ECMWF in green.
- A **black** flag indicates that the KNMI QC flag is set, such **winds** are likely to be **unreliable** but they may provide extra information to experienced users.



EUMETSAT EUMETVIEW

ASCAT Coastal Winds at 12.5 km Swath Grid - ... 🗸

Acquisition timestamp: 2022-06-03 09:33 Direction: 296 ° Speed: 6.90 m/s Backscatter coefficient: -0.10

ASCAT C Coastal Winds + Visible Image (from METEOSAT)

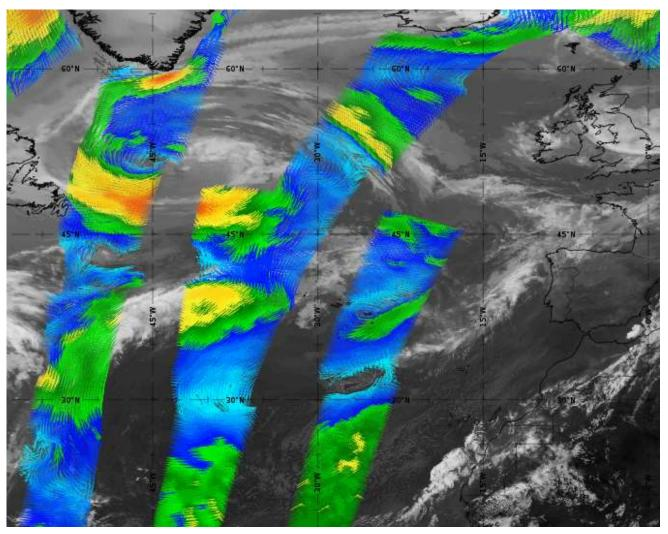
https://view.eumetsat.int/productviewer?v=default

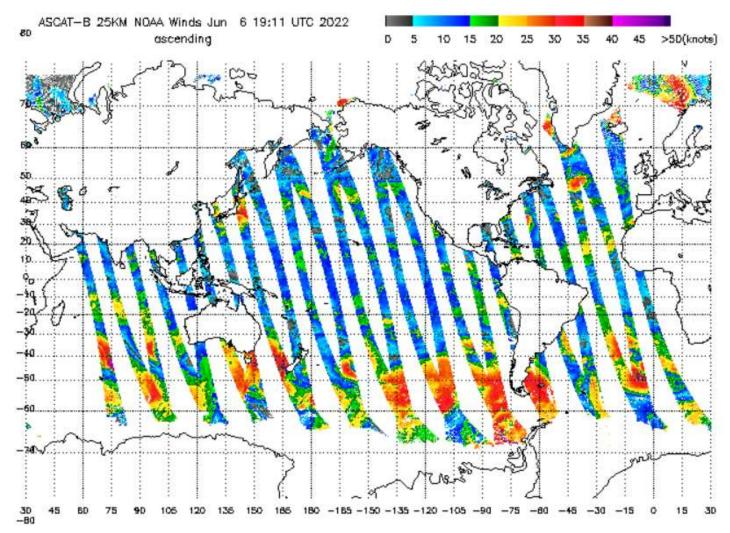
ASCAT Wind Speed 0.0 1.5 5.5 10.7 17.11 24.4 32.6 + m/s

EumeTrain ePort pro

ASCAT B and C + Infrared Image (from METEOSAT)

http://www.eumetrain.org/





Data corresponds to a 22 h buffer

www.eumetsat.int

https://manati.star.nesdis.noaa.gov/datasets/ASCATBData.php

slido

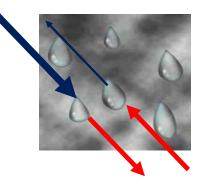
What can be the effect of rain on scatterometer winds?

(i) Start presenting to display the poll results on this slide.


Limitation of Ku-band Scatterometers

Three main effects of rain on scatterometer measurements are:

- 1) Double attenuation of the radar signal while passing through the atmosphere:
 - Retrieved wind speed
- 2) Enhancement of the radar return due to volume scattering from rain drops:
 - Wind speed ↑
- 3) Enhancement of the radar return due to rain modified ocean surface roughness:
 - Wind speed ↑
 - Wind direction can be lost





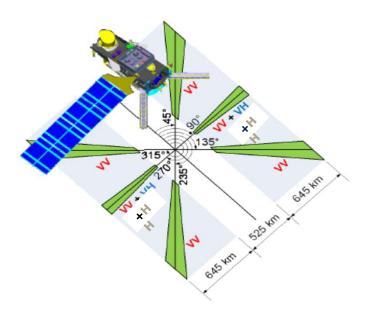


ASCAT winds are:

- 25-km areal winds
- practically instantaneous
- Less detection in the higher wind range (> 60 kt)
- Land contamination. The smallest coastal distance in the ASCAT-coastal product is 20 km
- Retrievals are impacted by rain (less in C-band than in Ku-band)

EPS-SG Scatterometer

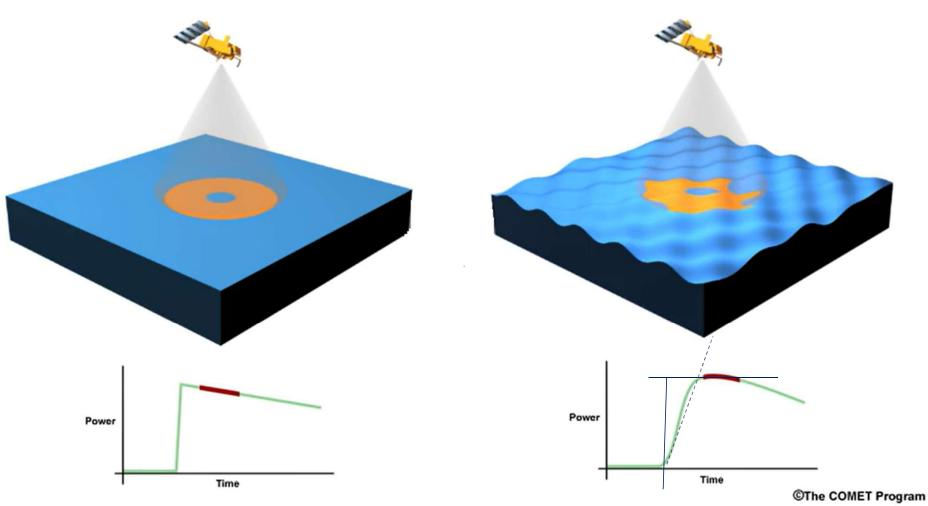
- Improvements of Metop-SG SCA over current Metop ASCAT
 - Better swath width (~650 km), thus improving the coverage and better resolving coastal winds
 - ASCAT sends and receives only vertical polarisation, whereas SCA has HH polarisation and cross-polarisation (HV and VH)
 - Improves the sensitivity to higher wind speeds.
 - VV channels saturate at about 25 m/s.



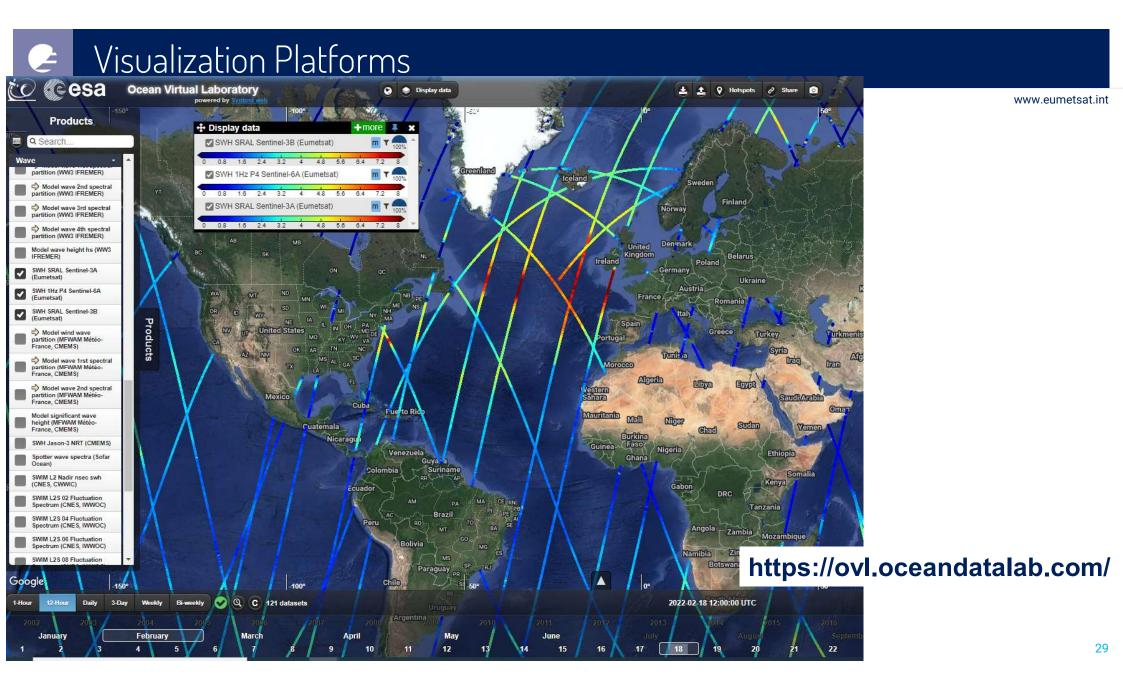
- Altimeters emit a pulse of microwave radiation with known power toward the surface
- The pulse interacts with the surface and part of the incident radiation is reflected back to the altimeter.
- The arrival time is related to the wind speed; the shape of the backscatters waveform allows to retrieve the several altimetry parameters (eg. SWH)

Altimeters – Estimating Significant Wave Height

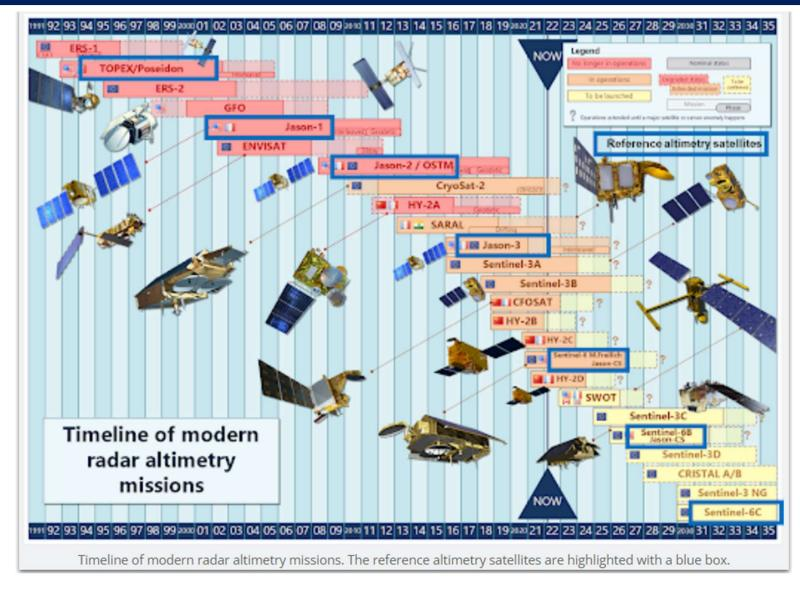




.eumetsat.int



History of Altimeters







Thank you!



• **15** June, 12:00 UTC - Recent Developments in Altimetry Measurements - Sentinel-6 Michael Freilich, with Ben Loveday, Vinca Rosmorduc, Christine Traeger Chatterjee and Hayley Evers-King